Form No. 10-300 (Rev. 10-74)

PHO500208

UNITED STATES DEPARTMENT OF THE INTERIOR NATIONAL PARK SERVICE

NATIONAL REGISTER OF HISTORIC PLACES **INVENTORY -- NOMINATION FORM** 

Stead Campus

Reno

Nevada

FOR MPS USE ONLY 5

RECEIVED

DATE ENTERED

FEB 23 1978

	OFF	INICTELLICATIONS IN COM	TO COMPLETE MATE	DAVAL DECLOTED FORM	
	SEE	INSTRUCTIONS IN HOW TYPE ALL ENTRIES			)
1	NAME				
X	HISTORIC	Lincoln County Co	urthouse		
3	AND/OR COMMON	Pioche Courthouse		ounty Courthouse	
2	LOCATIO		,	oundy bour emouse	
	STREET & NUMBER	Alternate Highway	93. Lacour St	(No number)	
	CITY, TOWN	Pioche	_ VICINITY OF	congressional distr Nevada	ICT
	STATE	Nevada	CODE 32	COUNTY Lincoln	CODE 017
3	CLASSIFIC	CATION			
	CATEGORY DISTRICT X_BUILDING(S)STRUCTURESITEOBJECT	OWNERSHIP  X_PUBLIC PRIVATE BOTH  PUBLIC ACQUISITION IN PROCESS BEING CONSIDERED	STATUS OCCUPIED UNOCCUPIED  X_WORK IN PROGRESS  ACCESSIBLE  X_YES: RESTRICTED YES: UNRESTRICTED NO	PRES  _AGRICULTURE _COMMERCIAL _EDUCATIONAL _ENTERTAINMENT _XGOVERNMENT _INDUSTRIAL _MILITARY	ENT USE  X_MUSEUM  PARK  PRIVATE RESIDENCE  RELIGIOUS  SCIENTIFIC  TRANSPORTATION  OTHER:
4	OWNER O	F PROPERTY			
	NAME	Lincoln County, N	e v a d a		
	STREET & NUMBER	NA			
	CITY, TOWN	Pioche	_ VICINITY OF	STATE Nevada	
5	LOCATIO	N OF LEGAL DESCI	RIPTION		
	COURTHOUSE, REGISTRY OF DEEDS	s,etc. Lincoln Count	y Courthouse		
	STREET & NUMBER	N A			
	CITY, TOWN	Pioche		state Nevada	
6	TITLE	NTATION IN EXIST			
	1968		363	XSTATE _COUNTY _LOCAL	
	DEPOSITORY FOR SURVEY RECORDS	Western Studies C	enter, Desert	Research Institut	e. UNR
	CITY, TOWN	Stead Campus		STATE	,

### CONDITION

CHECK ONE

CHECK ONE

X\_EXCELLENT

\_\_DETERIORATED

XUNALTERED \_\_ALTERED

X\_ORIGINAL SITE

\_\_GOOD \_\_FAIR

\_\_UNEXPOSED

RUINS

\_\_MOVED DATE\_\_\_\_

### DESCRIBE THE PRESENT AND ORIGINAL (IF KNOWN) PHYSICAL APPEARANCE

The structure has been recently restored, after sitting empty since 1938. Much structural stabilization went into strengthening walls, floors, and stairs; windows were replaced, lathwork and plastering redone, bricks were repointed and the trim painted; a modern heating system has been installed, and wiring brought up to code without damage to the historical integrity of the building. To date, this is Nevada's best restoration project, funded almost completely with Economic Development Authority funds. All of the restoration work was done through force account, supervised by the County.

It is the County's intention that the building be occupied, in part, by the State Park System, and opened to the public for historic interpretation.

Title to the Courthouse remains with Lincoln County.

# GENERAL STATEMENT

The Pioche (Lincoln County) Courthouse occupies a hill site enabling the adjacent jail to be reached via a door from the Courthouse's second floor. The structure faces north-east. Plan is rectangular, approximately 40 x 60 feet, with the long axis facing northeast.

The jail sits to the rear (south) of the Courthouse, and is attached by a covered walkway. To the east of the cell block is a brick and stone paved patio which may be reached either by ascending brick/stone steps from the street level or by exiting from the rear of the Courthouse.

## ARCHITECTURAL DESCRIPTION

Foundation: unknown.

Walls: front facade is brick laid in common bond which turns corners to key-in to stone rubble walls/brick forms quoin pattern, but is flush with stone. Front facade is divided into three recessed panels or bays which rise from stone water table course to brick string course.

<u>Windows</u>: lug sills of single brick course; no detailing of brick or wood at window sides in front/heads are radiating brick voussoirs/side windows feature surround of brick set flush with stone walls, radiating brick voussoirs at head. All windows are rectangular (vertical), doublehung and employ sash with lites in 6/6 arrangements.

<u>Doors</u>: first level entry (north) door features a semi-circular fan win-dow with 6 lites/entry is double doors set back from plane of wall/on either side of entry, approximately 8" from door jam is a separate.

# 8. SIGNIFICANCE

PERIOD	AREAS OF SIGNIFICANCE CHECK AND JUSTIFY BELOW				
_PREHISTORIC	_ARCHEOLOGY-PREHISTORIC	COMMUNITY PLANNING	LANDSCAPE ARCHITECTURE	RELIGION	
_1400-1499	_ARCHEOLOGY-HISTORIC	CONSERVATION	LAW	SCIENCE	
1500-1599	AGRICULTURE	ECONOMICS	LITERATURE	SCULPTURE	
_1600-1699	XARCHITECTURE	EDUCATION	MILITARY	_SOCIAL/HUMANITARIAN	
-1700-1799	ART	ENGINEERING	MUSIC	THEATER	
X 1800-1899	COMMERCE	EXPLORATION/SETTLEMENT	PHILOSOPHY	TRANSPORTATION	
_1900-	COMMUNICATIONS	_INDUSTRY	XPOLITICS/GOVERNMENT	_OTHER (SPECIFY)	
		INVENTION			
SPECIFIC DAT	ES	BUILDER/ARCHITECT			

### STATEMENT OF SIGNIFICANCE

The contract for the construction of the Lincoln County Courthouse, at Pioche, was awarded on August 26, 1871, and the structure was completed the following year. Its significance lies in the fact that for the next 66 years, it served the people of the southeastern corner of Nevada as a courthouse, jail, repository for records, seat of county government, and as a center for local and regional political activity.

Prior to the establishment of Pioche as the county seat of Lincoln County in 1871, this isolated area had been noted as much for its lawlessness as for the productivity of its mines. After 1871, county government became more effective, and the area was no longer a haven for rowdies, outlaws, and lawbreakers.

The Courthouse itself is of some note because of the manner in which its construction was financed. The original contract for the structure called for an expenditure of no more than \$26,000, yet the final cost to the taxpayers was something over \$800,000. The original contract was broken and the structure was completed by piecework at a much higher figure than originally anticipated. Bonds were issued in the amount of \$75,000 and considerable amounts of county script put out in lieu of hard cash. Although much of the script was issued to take care of other county obligations, it somehow came to be charged to the "Courthouse Debt," so-called. Lincoln County's inadequate tax assessment system and the decline in mining in the mid-1870's led to problems in redeeming the bonds and the script. Small payments were made on the bond interest periodically, but they did not keep pace and nothing was paid on the principal. Lincoln County tried to repudiate the debt in the 1880's, but lost several lawsuits over the issue.

In 1907, the State Legislature worked out a plan to refund the debt at 65% of the outstanding obligation, part of which was taken over by Clark County when it was carved out of the sourthern half of Lincoln County two years later.

The debt, principal and interest, was finally paid off in 1938, the same year the courthouse was abandoned and county offices relocated elsewhere in Pioche.

# 9 MAJOR BIBLIOGRAPHICAL REFERENCES

James W. Hulse, <u>Lincoln County</u>, <u>Nevada: 1864-1909</u>, <u>History of a Mining Region</u>, Reno, Nevada: <u>University of Nevada Press</u>, 1971, pp. 68-78.

B. Comments of the Comments of				
10 GEOGRAPHICAL DATA  ACREAGE OF NOMINATED PROPERTY 1/2 a C  UTM REFERENCES	cre			
A 7 17 7 2 3 9 5 10 4 2 0 1 1 1 1 NORTHING C VERBAL BOUNDARY DESCRIPTION	لميما	ZONE EASTING	. NORTHING	
Lincoln County Recorder's Block 35 (no lot number). McCannon Street borders r	Buildi	ng faces Lacour	thouse locat Street, wh	ed on ile
• F.			÷	
LIST ALL STATES AND COUNTIES FOR	PROPERTIES	OVERLAPPING STATE OR	COUNTY BOUNDA	RIES
STATE	ODE	COUNTY	Ÿ	CODE
STATE	ODE	COUNTY		CODE
Phillip I. Earl, Curator of Exonganization Robert Fink Nevada State Park STREET & NUMBER  201 South Fall State CITY OR TOWN Carson City	System	May (702)	cal Society DATE 10. 1977 TELEPHONE 885-4370 STATE evada	AND
12 STATE HISTORIC PRESERV	ATION O			
THE EVALUATED SIGNIFIC				
NATIONAL	STATEX_	L	OCAL	
As the designated State Historic Preservation Office hereby nominate this property for inclusion in the criteria and procedures set forth by the National Pa	National Regis			
STATE HISTORIC PRESERVATION OFFICER SIGNATURE	John	s L. Med	ائر	
TITLE Administrator	<u> </u>	`	DATE June 8	, 1977
FOR NPS USE ONLY I HEREBY CERTIFY THAT THIS PROPERTY IS IN	NCLUDED/IN T	HENATIONAL REGISTER		
6/1/ha-	L	A,	DATE 🔪	23 78
ATTEST Office of Anchedoor AND HIS	STORIES PROPERTY.	NATION KEE	RER OF THE NAT	TONAL REGISTRE
KEEPER OF THE NATIONAL REGISTER				

Form No. 10-300a (Rev. 10-74)

# UNITED STATES DEPARTMENT OF THE INTERIOR NATIONAL PARK SERVICE

# NATIONAL REGISTER OF HISTORIC PLACES INVENTORY -- NOMINATION FORM

FOR NPS USE ONLY JUL 5 1977

DATE ENTERED

FEB 23 1978

**CONTINUATION SHEET** 

ITEM NUMBER 7

PAGE 2

Architectural Description (cont.)

fixed, vertical side light with lug sill and round heads. Second floor door opens to balcony/porch roof/door is similar to first level entry except fan lite is segmental and not semi-circular.

Porch: access to porch is via four stone risers to water table course (fifth riser)/no columns support projecting overhead balcony and railing.


<u>Parapet</u>: above string course, a brick dentil range supports a projecting false cornice of brick.

Roof: low hipped composition roof behind parapet.

# BRIEF INTERIOR DESCRIPTION

Interior condition is good, having been recently restored with EDA funds. The courtroom is restored with judge's bench and audience seating.

Room Arrangement: central hall with rooms on either side; rooms join with interior doors. Stairway against east wall of hall leads to second level. Courtroom is on second floor at rear of building/axis of courtroom aligns with short axis of building (southeast-northwest). Wood plank floors.



N

S

Ţ

R


N

0

S

B. S

E



UNITED STATES DEPARTMENT OF THE INTERIOR NATIONAL PARK SERVICE

# NATIONAL REGISTER OF HISTORIC PLACES PROPERTY PHOTOGRAPH FORM

	AAAPP.000	********	S. Adama	******	24400
					9/8
				<b>***</b>	-
		<b>***</b>	ØM		
<b>888</b>					
		1977	w.		3
		œ.			
				<b></b>	9
	- T	3	***		
40		വ			
			2		
	<b>/////</b> •				-
7		me)			7
					113
		VED			
1	88.4	щ.			2
	985	-			<u> </u>
1000		щ			ш
FOR NPS USE ON	w.	HECE			DATE ENTERED
9		~			<b>*</b>
400	NW 100	and.	39900	200.000	3 m

SEE INSTRUCTIONS IN HOW TO COMPLETE NATIONAL REGISTER FORMS TYPE ALL ENTRIES -- ENCLOSE WITH PHOTOGRAPH

1 NAME

HISTORIC

Lincoln County Courthouse

AND/OR COMMON

Pioche Courthouse/Old Lincoln County County Courthouse

2 LOCATION

-VICINITY OF

Lincoln

Nevada

STATE

PHOTO REFERENCE က

Pioche

CITY, TOWN

PHOTO CREDIT

Nevada State Parks

**NEGATIVE FILED AT** 

DATE OF PHOTO

Carson City Nevada State Parks, 201 S. Fall,

4 IDENTIFICATION

DESCRIBE VIEW, DIRECTION, ETC. IF DISTRICT, GIVE BUILDING NAME & STREET


view of rear (south) wall of courthouse, plus east wall of jail

view looking to northwest

INT: 2983-75

PHOTO NO. 2.

Form No. 10-301a (Rev. 10-74)



Form No. 10-301a (Rev. 10-74)

UNITED STATES DEPARTMENT OF THE INTERIOR NATIONAL PARK SERVICE

# NATIONAL REGISTER OF HISTORIC PLACES PROPERTY PHOTOGRAPH FORM

FEB 23 1978 JUL 5 FOR NPS USE ONLY DATE ENTERED RECEIVED

SEE INSTRUCTIONS IN HOW TO COMPLETE NATIONAL REGISTER FORMS TYPE ALL ENTRIES -- ENCLOSE WITH PHOTOGRAPH

1 NAME

HISTORIC Lincoln County Courthouse

AND/OR COMMON
Pioche Courthouse/ Old Lincoln County Courthouse

2 LOCATION

CITY, TOWN Pioche

COUNTY

VICINITY OF

STATE Nevada

3 PHOTO REFERENCE

РНОТО СВЕDIT Nevada State Parks System

рате ог рното 1977

NEGATIVE FILED AT Novada State Parks, 201 S. Fall, Carson City

4 IDENTIFICATION

DESCRIBE VIEW, DIRECTION, ETC. IF DISTRICT, GIVE BUILDING NAME & STREET

Detail of front (north) door

PHOTO NO.